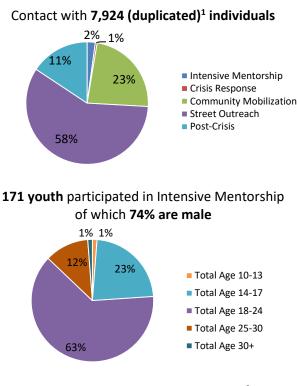


The Mayor's Office Violence Prevention Services – in partnership with the Department of Children, Youth, and their Families and the Department of Public Health, oversee the Street Violence Intervention Program, a street outreach and crisis response program for youth-related street violence.

SVIP Contact Demographics – August 2017				
Male	5,058	African American	3,702	
Female	2,859	Latino	1,289	
Total	7,917	White	635	
10-13	791	Asian	309	
14-17	1,870	Pacific Islander	1,284	
18-24	2,220	Other Ethnicity	189	
25-30	772	Unknown	23	
Age 30+	2,263	Total	7,917	
Total	7,916			



30% of outreach activities (167 of 563)² occurred in Housing Developments

Crisis Response

Respond to youth-related homicides, shootings, and stabbings to reduce the rate of violent incidents

SVIP responded to 2 crisis events

Events

- 0 Bayview/Hunter's Point
- 2 Mission
- 0 Visitacion Valley/Oceanview-Merced-Ingleside
- 0 Western Addition/Tenderloin/South of Market

Events Included 1 Homicide and 4 Shootings Shooting 11% Homicide 45% Aggravated

Assault

Stabbing

33%

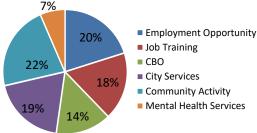
119

Street Outreach

Conduct intervention and Prevention through daily canvassing of identified schools and neighborhood "hot zones"

4,629 individuals contacted through daily street outreach 1,715 Linkages to Supportive Services

Activities	% Served	
125	24%	Bayview/Hunter's Point
65	30%	Mission
82	14%	Visitacion Valley/Oceanview-Merced-Ingleside
146	32%	Western Addition/Tenderloin/South of Market



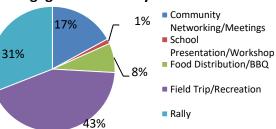
Community Mobilization

Provide public education and community mobilization efforts in neighborhood "hot zones"

1,842 individuals attended 55 community activities

Activities	% Served	
9	14%	Bayview/Hunter's Point
20	15%	Mission
14	26%	Visitacion Valley/Oceanview-Merced-Ingleside
6	13%	Western Addition/Tenderloin/South of Market

Engagement Activity Attendance



¹Individuals are identified as "duplicate" as they may have received more than one SVIP service

²Alice Griffith (23; 13.8%), Harbor Road (22; 13.1%), Potrero Hill (26; 15.6%) West Point (4; 2.4%) Bernal Dwellings (2; 1.2%); Alemany (9; 5.4%), Brighton Courts (10; 6.0%), Sunnydale (28; 16.8%) Hayes Valley (25; 15.0%), Robert B. Pitts (17; 10.2%), Westside Courts (1; 0.6%)