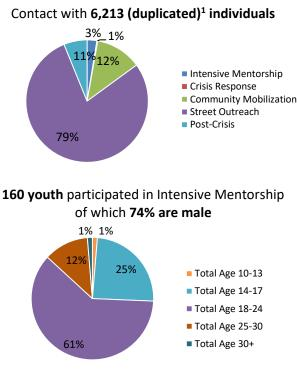


The Mayor's Office Violence Prevention Services – in partnership with the Department of Children, Youth, and their Families and the Department of Public Health, oversee the **Street Violence Intervention Program**, a street outreach and crisis response program for youth-related street violence.

SVIP Contact Demographics – October 2017				
Male	4,261	African American	4,089	
Female	1,945	Latino	665	
Total	6,206	White	168	
10-13	552	Asian	315	
14-17	1,245	Pacific Islander	891	
18-24	1,850	Other Ethnicity	17	
25-30	659	Unknown	68	
Age 30+	1,899	Total	6,213	
Total	6,205			



43% of outreach activities (250 of 559)² occurred in **Housing Developments**

Crisis Response

Respond to youth-related homicides, shootings, and stabbings to reduce the rate of violent incidents

SVIP responded to 7 crisis events

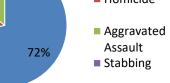
Events

- **3** Bayview/Hunter's Point
- 4 Mission
- 0 Visitacion Valley/Oceanview-Merced-Ingleside
- **0** Western Addition/Tenderloin/South of Market

Events Included 1 Homicide and 5 Shootings 14% Homicide

14%

45%

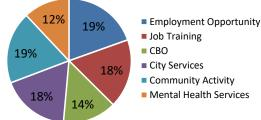


Street Outreach

Conduct intervention and Prevention through daily canvassing of identified schools and neighborhood "hot zones"

4,901 individuals contacted through daily street outreach 3,416 Linkages to Supportive Services

% Served	
39%	Bayview/Hunter's Point
14%	Mission
22%	Visitacion Valley/Oceanview-Merced-Ingleside
25%	Western Addition/Tenderloin/South of Market
	39% 14% 22%



Community Mobilization

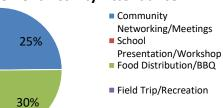
Α

Provide public education and community mobilization efforts in neighborhood "hot zones"

756 individuals attended 33 community activities

Activities	% Served	
3	1%	Bayview/Hunter's Point
17	6%	Mission
8	79%	Visitacion Valley/Oceanview-Merced-Ingleside
4	12%	Western Addition/Tenderloin/South of Market

Engagement Activity Attendance



Rally

¹Individuals are identified as "duplicate" as they may have received more than one SVIP service

²Alice Griffith (38; 15.2%), Harbor Road (22; 8.8%), Potrero Hill (34; 13.6%) West Point (5; 2.0%) Bernal Dwellings (5; 2.0%); Alemany (19; 7.6%), Brighton Courts (24; 9.6%), Sunnydale (42; 16.8%) Hayes Valley (41; 16.4%), Robert B. Pitts (13; 5.2%), Westside Courts (7; 2.8%)